Corporate Update



10 September 2015



Buru Energy at a glance

- ASX listed S&P/ASX All Ords
- Market capitalisation ~A\$130M
- Strong balance sheet +A\$40M cash
- Experienced management and Board with "skin in the game" and supportive cornerstone shareholders
- Sole focus on the Canning Superbasin in northwest Western Australia
- Whole of basin strategic acreage position of net ~45,000 square kms / 11 million acres
- High equities of ~50% in all core permits
- Major international partner Mitsubishi Corporation
- Operator of all core permits with ~50 staff in Perth/ Broome/ Kimberley
- Significant conventional oil discovery at Ungani, with encouragement from first follow-up wildcat exploration well and significant upside potential from exploration trend
- Multi TCF tight gas resource defined with high liquids content - stimulation phase completed
- Extensive exploration and appraisal drilling program underway

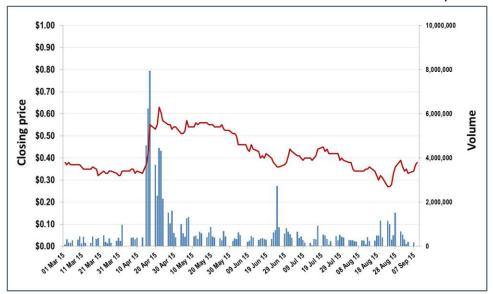


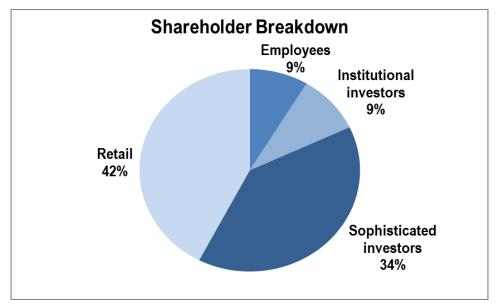
Corporate Overview

Company		
Formed	2008	
Ticker	ASX:BRU	
Index	S&P/ASX All Ords	
Shares on issue	~340 million	
Share price	~\$0.38	
Market Cap	~\$130 million	
Cash on hand	~\$41.9 million (at 30 June)	
Net Acreage	45,620 sq km 11.2 million acres	
Key Partners	Mitsubishi, Quadrant	

Board	
Eric Streitberg	Executive Chairman
Eve Howell	Non Executive Director
Robert Willes	Non Executive Director

6 month share price





Corporate History

2007 - Unique basin wide position established (one off opportunity)

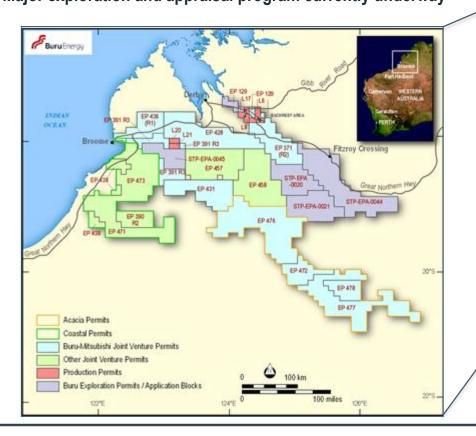
2010 - Farmed out to Mitsubishi (~\$150mm deal)

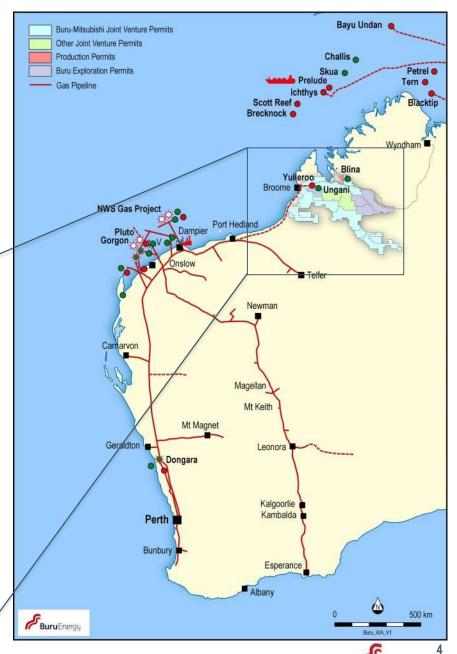
2010-2013 - Identified and quantified potential world class tight gas opportunity

2011/2012 - Discovered , appraised and started production from Ungani Oilfield, first significant discovery in the basin for 30 years

2015 - Ungani developed and brought into commercial production.

Major exploration and appraisal program currently underway





2015 Focus

Unique window of opportunity for Buru Energy

- Focus on core areas that have the highest prospectivity and lowest risk
- Well funded, unique low cost operating window
- Extensive prospect portfolio built up over the last two years

Value delivery

- Current climate ideal for getting the business back to basics
- Step by step approach through concluding agreements and renegotiations
- Value and costs focused management team

Costs reductions provide window of opportunity

Drilling costs more than halved - a revolution in technology and process

- Reductions made possible by stepping away from "old" oilfield technology
- Cost reductions and efficiency from US unconventional and Australian CSG drilling practices
- Contractor confidence, skills and experience transfers performance risk to the contractor where it belongs and can be properly managed
- Two rigs contracted Atlas Rig 2 and DDH1 Rig 31

Other services also very cost competitive

- Stimulation services very keenly priced
- Seismic costs also at very competitive levels



DDH Rig 31



Atlas Rig 2



Ungani Oilfield

Commercial production commenced – cash flow being generated

Excellent reservoir performance : confirmed by Extended Production Test and current initial flows

Production during EPT: ~470,000 bbls gross (Buru 50%)

Sales underway: first two commercial cargoes sold:

Commercial startup process completed on time without incident

■ Traditional owner agreements: completed for Production Licences

■ **Production Licences**: granted

■ Consent to Operate: FMP, safety case, environmental plans etc, approved

■ **Start date:** 16 July 2015

■ Funding Agreement Completed: with Mitsubishi for capital development costs

Production targets and Resources

■ Initial startup at 1,250 bopd - next target 2,500 then 3,000 bopd Buru's internal resource estimates

■ Buru's view of the Contingent Resources of the Ungani Field are as follows, in millions of barrels - Buru's share is 50% of the following estimates

Ungani Oilfield Original Contingent Recoverable Resources (100%WI, MMstb)				
1C	2C	3C		
3.9	6.1	9.4		

Note: The full contingent resource statement in accordance with ASX listing rules was set out in Buru ASX release of 28 April 2015 "Operations Update and AGM presentation"











Oil: Conventional Prospects

Extensive high prospectivity portfolio Ungani Trend

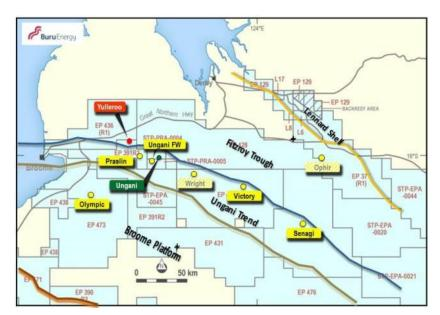
- Conventional vuggy dolomite reservoir discovered in 2011
- Structures are readily imaged by geophysics
- Trend covers over +120 kms by 40 kms (+1 million acres)
- First exploration drilling underway since Ungani North oil discovery in 2012, with initial success at Praslin 1

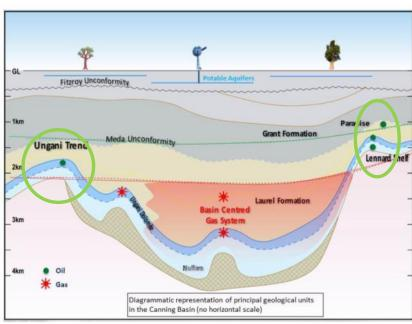
2015 program

- Detailed mapping of the whole trend has identified an extensive prospect portfolio
- Recent Jackaroo 3D has identified numerous prospects, relatively small but low risk.
- First well Praslin 1 located in Jackaroo 3D interpreted oil column intersected, testing shortly
- Second well Victory 1 spudded
- Following wells: Senagi 1, Ungani FW

Other Conventional Oil Plays to be confirmed

- Paradise area Ophir 1 updip test of Paradise oil discovery planned, many additional prospects in that area
- Buru 100% Blina area reef test



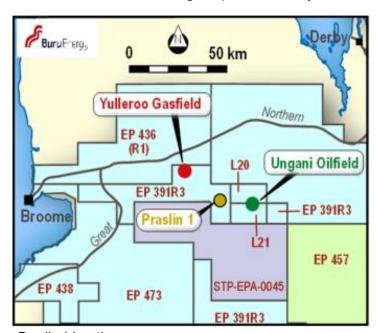




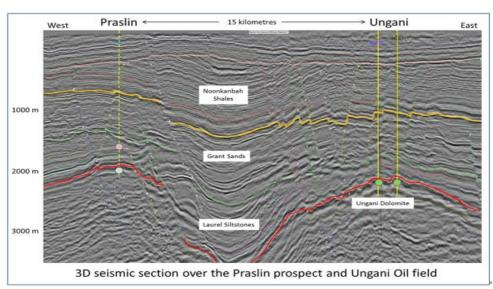
Oil Exploration: Praslin 1 results

Praslin 1

- Conventional vuggy dolomite reservoir intersected
- Interpreted 23 meter hydrocarbon column at top of the section
- Well plugged back from TD of 2,512 to interpreted base of hydrocarbons in the well
- Requires testing to quantify reservoir fluid content and productivity
- Currently preparing for pump test as soon as equipment is mobilised
- Excellent confirmation of Ungani petroleum system



Praslin 1 location map





Atlas Rig 2 at Praslin 1 location

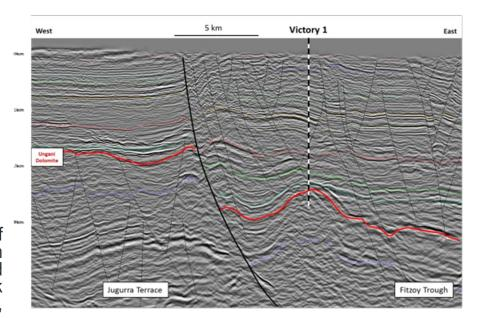


Oil Exploration: Victory 1 currently drilling

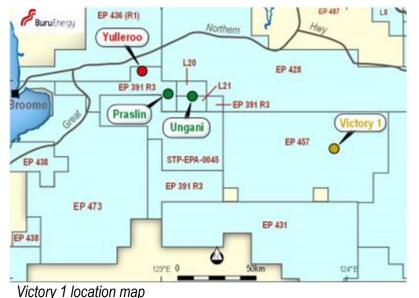
- Buru Energy 37.5% equity interest and operator
- Large conventional oil and gas target in Ungani Dolomite and Laurel Formation
- 2,600 maximum TD with Atlas Rig 2, 34 day drill time
- Large potential Buru Energy estimate of gross Prospective Recoverable Resources (unrisked) of the Victory prospect (in mmbbls):

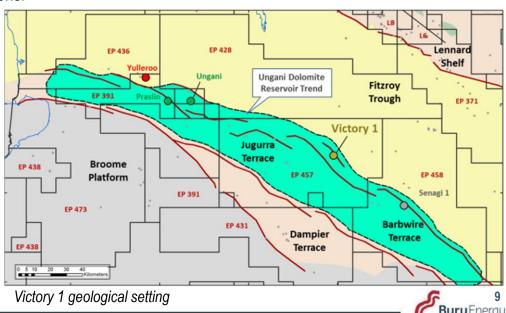
Best Estimate: 40, Low: 7, High: 98

Prospective resources are the estimated quantities of petroleum that may be potentially recovered by the application of a future development project and relate to undiscovered accumulations. These estimates have both an associated risk of discovery and a risk of development. Further exploration, appraisal and evaluation is required to determine the existence of a significant quantity of potentially moveable hydrocarbons.



2D seismic line over Victory 1 location





Laurel Tight Gas regional resource

Resource

■ +100 TCF in the BCGS and +1Bn bbls oil (gross) - with 47 TCF gas net to Buru (**independent estimates of prospective resources)

Tight Gas Pilot Exploration (Fracc) Program

Regulatory Approvals

- WA Environment Minister upheld EPA decision that:
 Buru's "small scale, limited duration 'proof of concept' exploration proposal is unlikely to have a significant effect on the environment"
- DMP approvals subsequently received for Environment Plan, Operational Plan and Safety Plan

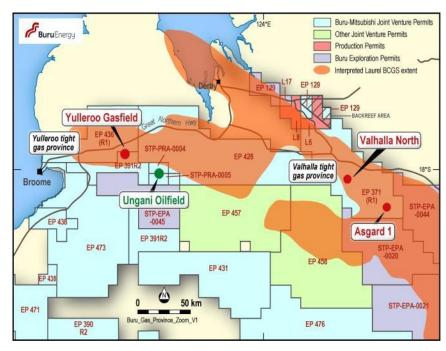
Traditional Owners

Traditional owner groups independent scientific advice supported the EPA conclusions

- Agreement for eastern wells program received from Noonkanbah community, preliminary work carried out in late 2014
- Yawuru community discussions ongoing
- Nyikina Mangala community independent review process completed with same results – program is low risk to the environment (TGS program is not on NM areas)

Operational

- Contracts reviewed and agreed in light of industry downturn with significant cost reductions
- Stimulation program completed with encouraging initial results



	Prospective Resources (net to Buru)			
Product	Low Case (MMbbl/TCF)	Best Estimate Case (MMbbl/TCF)	High Case (MMbbl/TCF)	
Condensate	226	1,177	4,717	
Natural Gas	12	47	150	
Values have been rounded to the nearest TCF and MMbbl				

^{**} Refer to ASX Release dated 8 February 2013 (Evaluation date). Deterministic method used.

The estimated quantities of petroleum that may potentially be recovered by the application of a future development project(s) relate to undiscovered accumulations. These estimates have both an associated risk of discovery and a risk of development. Further exploration appraisal and evaluation is required to determine the existence of a significant quantity of potentially moveable hydrocarbons.

Laurel Tight Gas Pilot Exploration Program (TGS)

Stimulation Phase

- The Condor Energy pumping crew has completed stimulation operations at the Asgard 1 and Valhalla North 1 wells as planned
- Condor energy crew has been demobilised from VN site
- Production tubing is now being installed in the wells in preparation for flow testing
- Promising initial results with short term initial flow back from the last stages of the Asgard and Valhalla North wells up the 7 inch casing having strong returns of stimulation fluid with accompanying gas

Environmental

- All operations have been carried out in accordance with all government and regulatory approvals
- Continuous environmental, water and seismic monitoring ongoing
- No effects of the operation on the environment have been observed by this monitoring program

Traditional Owner

- The operations have been carried out with the full co-operation of the Traditional Owners of the area, the Yungngnora (Noonkanbah) people
- Up to 30 Yungngnora people directly involved in the operation, providing access control, camp assistance, and assisting the Condor crew with materials handling and pressure pumping operations on site.

Further results of the operation will be made available as they are obtained.



Koolkarriya rangers conducting water sampling



Condor Energy on location at Asgard 1



Exploration Program - Geophysical

Targeted Programs for 2016 Exploration

Seismic acquisition

Using technologically advanced "nodal" systems with lower environmental footprint and better data.

Costs have come down significantly due to industry downturn.

Terrex seismic crew currently being mobilised to site

3D seismic

Systematic exploration with 3D program on Ungani Trend

- Yakka Munga 3D (200 sq kms) targeting:
 - Bickley structure Conventional Ungani lookalike with potential gas upside
 - Yakka Munga structure regional high with multiple targets

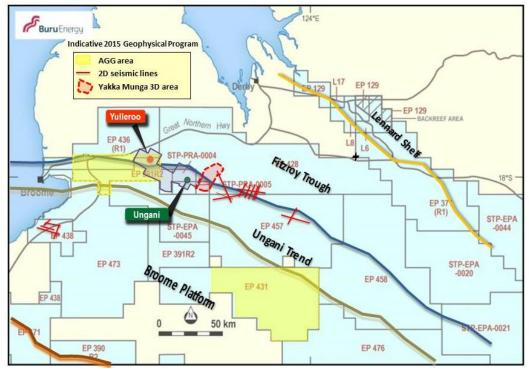
2D seismic

Prospect oriented 2D surveys targeting:

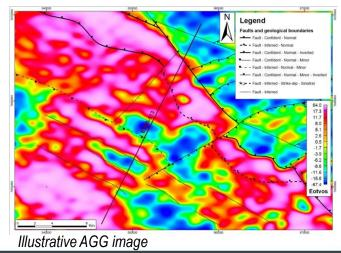
- Ungani style structures
- Conventional gas prospects

Aerogravity:

- Excellent regional exploration tool
- Previous surveys have provided detailed geological data for prospect mapping
- Extensive surveys infilling previous grids completed



Buru Energy 2015 program locations



Conventional Gas (2016 program)

New Geological Concepts Enhance Prospectivity

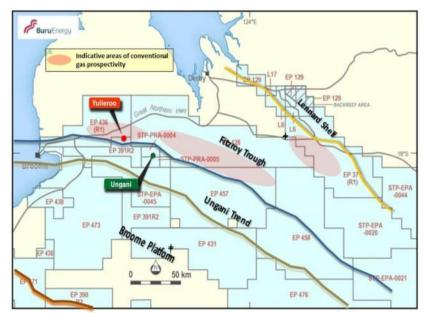
- Work over the last two years has defined much higher conventional gas potential than previously recognised
- Ungani style prospects in the gas window particularly attractive
- Possible oil as well as gas given the high oil generative capacity of the section

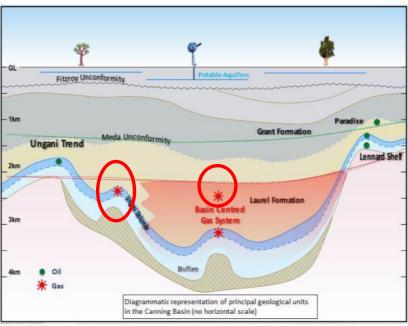
Upside

- Conventional gas projects cheaper and quicker to develop
- Prospects of a scale to support pipeline development or local power and petrochemical projects
- Current portfolio contains numerous prospects
- Additional upside and prospects likely to be defined by 2015
 3D program over Bickley and Yakka Munga and 2D over Raphael

Evaluation program

- Requires bigger rig than in use for 2015 program
- Will need to drill several prospects to justify rig mobilisation and give higher chance of success
- Ideal farmout program







Gas Market Dynamics

Local markets

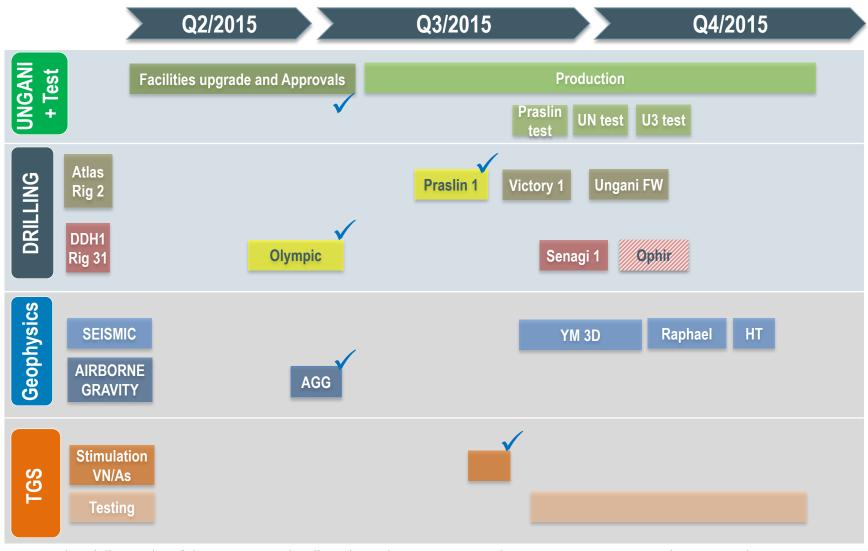
- Excellent potential for initial gas sales into the Kimberley
- Market includes power generation (15-20TJ/day), mineral processing (15-20TJ/day), small scale gas to liquids (10TJ/day) and domestic and transport (5-10 TJ/day)
- Local potential of 60 TJ/ day with total quantities of up to 200 PJ over 10 years
- Comparatively modest volumes that are possible to supply from conventional sources
- Current planning for conventional exploration program in 2016 plus review of currently identified resources for conventional potential
- World scale methanol production would require +1TCF over 20 years.

Ex Canning markets

- Analysis of SW markets suggests short term oversupply with gaps opening post 2020
- Strong demand in the Pilbara for power generation and transport
- Pipeline to Port Hedland requires approx. 400PJ of demand and reserves to support



2015 Program – Indicative Timeline



Note: Note that drilling order of the Ungani trend wells is dependent on operational requirements to optimise the program logistics and the most efficient rig utilisation

All of Buru Energy's operations and activities are subject to joint venture, regulatory and other approvals and their timing and order may also be affected by weather, availability of equipment and materials and land access arrangements, including native title arrangements. The order of drilling of these wells and the timing of acquisition of seismic is also dependent on operational matters.

Funding

Current Situation

Cash end of June quarter ~A\$41.9M, budgeting for ~A\$26M at year end

Ungani development

- Relatively low cost main cost is wells
- Broome Export facility off balance sheet funding
- Cash flow positive at current oil prices
- Mitsubishi Funding agreement reset (\$27.5M) with full carry through end 2016 of up to \$9M Buru share of development capital expenditure with production hurdles in future tranches

Oil exploration program

- Olympic 1 well completed, fully funded via Quadrant farmin
- Ungani appraisal included in the MC funding for Ungani development capital
- Ungani trend oil wells funded from internal resources
- 2D seismic funded internally
- 3D seismic funded internally

Laurel Tight Gas pilot program

- Funded from Alcoa escrow agreement
- Alcoa agreement renegotiated with next repayment due in mid 2017

Forward Funding

Oil exploration

Wider exploration via excess cash from Ungani and internal sources

Conventional Gas exploration

■ Funded through farmout/internal resources

Tight Gas appraisal and development

Laurel farm-in partner planned to be introduced after flow testing





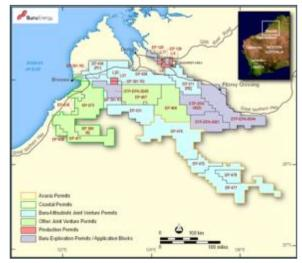




Buru Energy value drivers

- Pivotal moment for the Buru Energy oil business
- Funding in place
- Traditional Owner agreements secured
- Ungani commenced commercial production
- Costs driven down
- 5 to 7 well oil exploration program commenced May 2015
- Significantly increased conventional gas potential
- Tight gas fundamentals remain strong with fracs underway
- 3D and 2D seismic and AGG to develop additional prospects for 2016

A very exciting program!











The sun rises on the Canning Basin

Important Notice and Disclaimer

Disclaimer

This document has been prepared by Buru Energy Limited ABN 71 130 651 437 ("Buru Energy"). This presentation contains certain statements which may constitute "forward-looking statements". It is believed that the expectations reflected in these statements are reasonable but they may be affected by a variety of variables and changes in underlying assumptions which could cause actual results or trends to differ materially, including, but not limited to:

price fluctuations, actual demand, currency fluctuations, drilling and production results, reserve and resource estimates, loss of market, industry competition, environmental risks, physical risks, legislative, fiscal and regulatory developments, economic and financial market conditions in various countries and regions, political risks, project delays or advancements, approvals and cost estimates.

All of Buru Energy's operations and activities are subject to joint venture, regulatory and other approvals and their timing and order may also be affected by weather, availability of equipment and materials and land access arrangements, including native title arrangements.

Although Buru Energy believes that the expectations raised in this presentation are reasonable there can be no certainty that the events or operations described in this presentation will occur in the timeframe or order presented or at all.

No representation or warranty, expressed or implied, is made by Buru Energy or any other person that the material contained in this presentation will be achieved or prove to be correct. Except for statutory liability which cannot be excluded, each of Buru Energy, its officers, employees and advisers expressly disclaims any responsibility for the accuracy or completeness of the material contained in this presentation and excludes all liability whatsoever (including in negligence) for any loss or damage which may be suffered by any person as a consequence of any information in this presentation or any error or omission there from. Neither Buru Energy nor any other person accepts any responsibility to update any person regarding any inaccuracy, omission or change in information in this presentation or any other information made available to a person nor any obligation to furnish the person with any further information.

All dates in this presentation are for calendar years. All references to \$ are in Australian currency, unless stated otherwise.

Competent Person's Statements

Information in this presentation related to petroleum resources of the Ungani Oilfield is based on information compiled by Dr Stuart Weston who is a consultant to Buru Energy Limited. Dr Weston has over 19 years experience in petroleum exploration and engineering, holds a Bachelor Degree in Physics, a PhD in Petroleum Engineering and is a member of SPE. Dr Weston is qualified in accordance with ASX Listing Rules and consents to the inclusion of the information in this document.

Information in this presentation related to exploration and production estimates and results is based on information compiled by Eric Streitberg who is an employee of Buru Energy Limited. Mr Streitberg is a Fellow of the Australian Institute of Mining and Metallurgy and the Australian Institute of Company Directors, and a member and Certified Petroleum Geologist of the American Association of Petroleum Geologists. He has over 40 years of relevant experience. Mr Streitberg is qualified in accordance with ASX Listing Rules and consents to the inclusion of the information in this document.